### **URBAN MOBILITY**

NOVEMBER 2013
FUKUOKA, JAPAN
URBAN TRANSPORTATION
UN-HABITAT

H.W. SOMARATHNE

**ASSISTANT DIRECTOR (PLANNING)** 

URBAN DEVELOPMENT AUTHORITY

**SRI LANKA** 

Urban Transportation overview
People and goods to, from and within cities.
25% urban area

Mode of transport

Land – Roads, Rail, Path ways, Walk ways,

Sea (Water base)

Air

### Infrastructure condition, Laws / Regulations

Public thoroughfare Act 1861

Southern express way Act


•National Highways Act





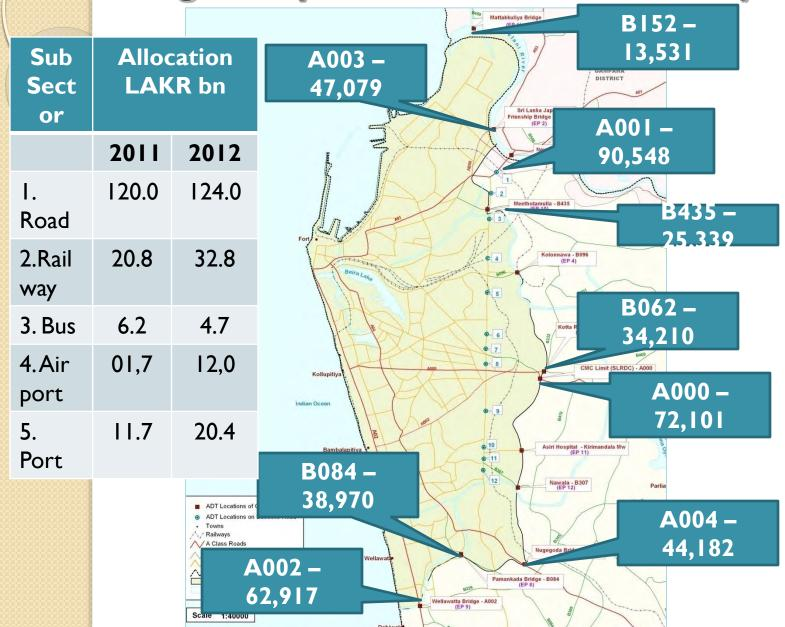


public mobility in urban area





Average Daily Traffic at Colombo Entry Points



#### TRAFFIC PATTERN OF COLOMBO

- Daily Traffic Volume 567,405 Veh/day
- Vehicle categories

```
Cars - 31.32 % (177,700.07 Veh/Day)
```

- Average speed 20 25 km/hr
- No of Signalized junctions

Maintained by CMC - 48 Nos


## Issues and Challenges

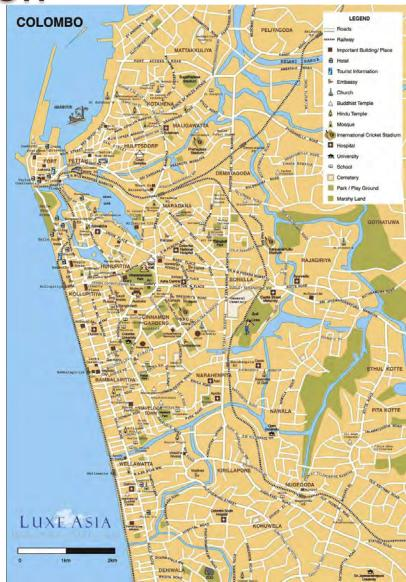
- Lack of proper land use plan
- Inadequate capacity and linkage of road network
- Less public transport usage
- Public transport system not organized
- Connection of public transport modes

# Development of Urban mobility

- Maximum use of urban water way for public transport
- Development of walkways and paths
- Design arrangements within buildings for uninterrupted moment of public
- Traffic signal installation
- Area Traffic Control system
- Study for elevated road in Colombo area
- Colombo Urban Transport Study
- Public/ government partnership
- Policy changes

Enough canals and water ways for urban transportation





### Way forward

- Sri Lanka presently use majority on land
- Development of metro, light train, LRT and BRT
- Water base transportation system development
- Implementation of western region transport plan
- •Link administrative capital with train network
- Technical and financial support needed